

# **Shoreline Regeneration**

**Phase C Works – Appendix B Illustrations** 











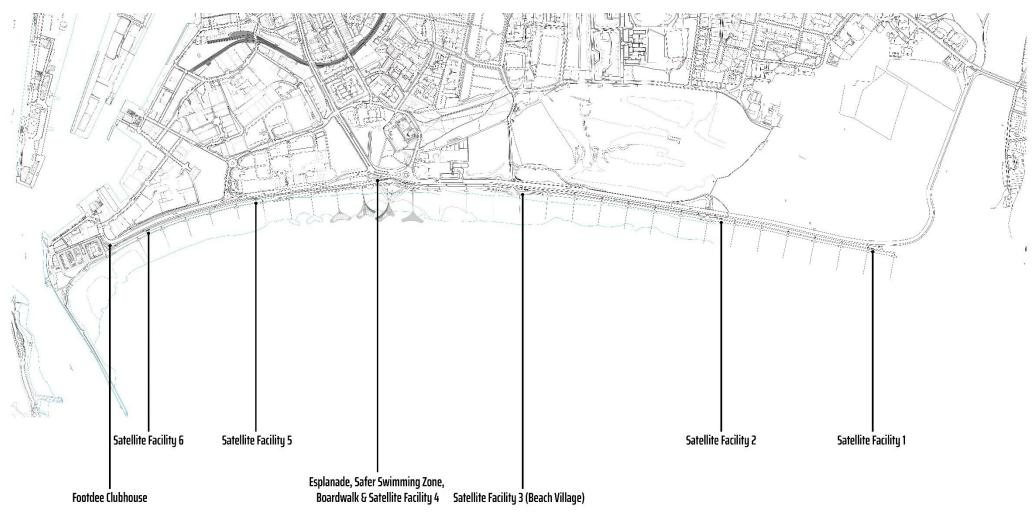


Fig 1 - Location Plan illustrating the 7-intervention location along the Beachfront












Fig 2 - illustrating the 7-interventions integration into the wider Masterplan







Fig 3i - illustrating Boardwalk (Option A), Beach Interface & Safer Swimming Zone







Fig 3ii - illustrating Boardwalk (Option B), Beach Interface & Safer Swimming Zone







Fig 4i - illustrating Esplanade, Boardwalk (Option A) & Beach Interface







Fig 4ii - illustrating Esplanade, Boardwalk (Option B) & Beach Interface







Fig 5i – illustrating the Safer Swimming Zone tying into the Shoreline & Boardwalk (Option A)



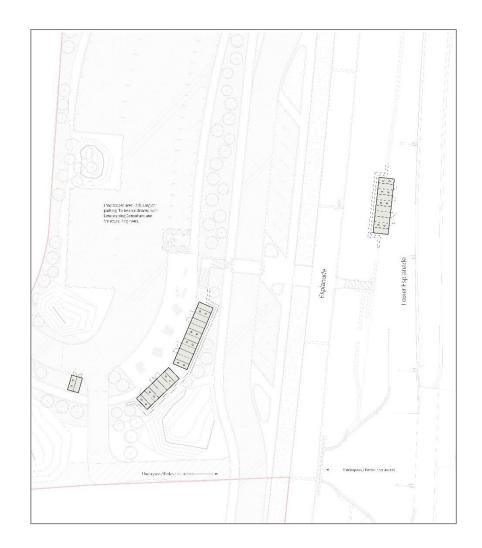




Fig 5ii – illustrating the Safer Swimming Zone tying into the Shoreline & Boardwalk (Option B)







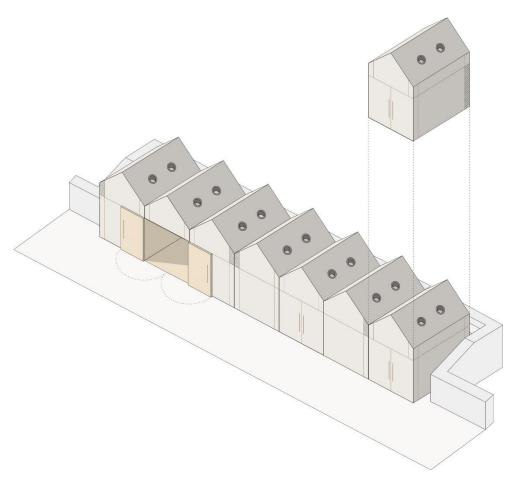


Fig 6 – illustrating the Beach Village & Typical Satellite Facilities





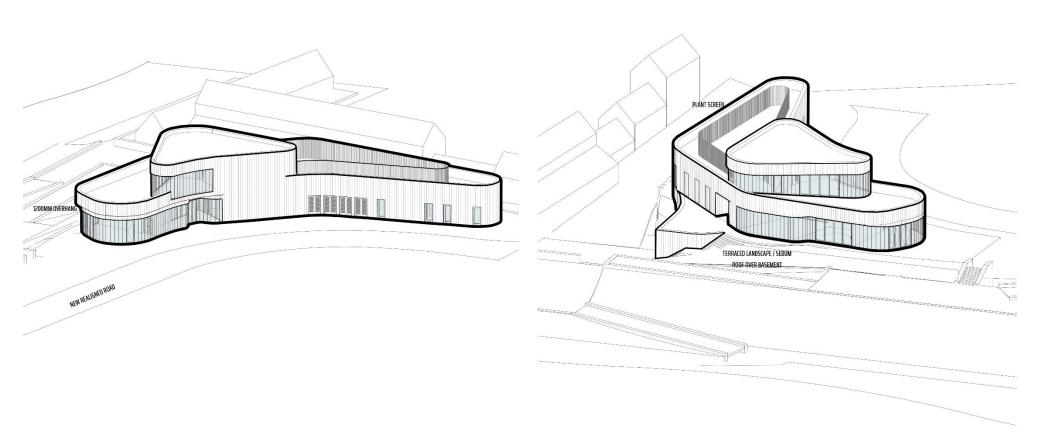


Fig 7 – illustrating the Community Clubhouse